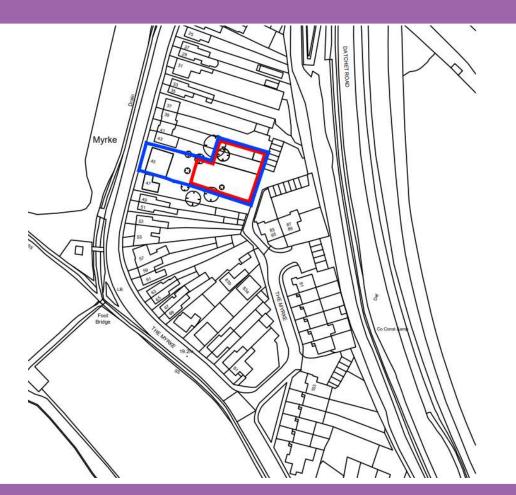
# 45 The Myrke, Datchet Ref: P/16947/002









# 3 - Aerial context





# 4 – Access approach





#### 5 – Access road





#### 6 – Access road





#### 7 – Access road





# 8 – Site frontage



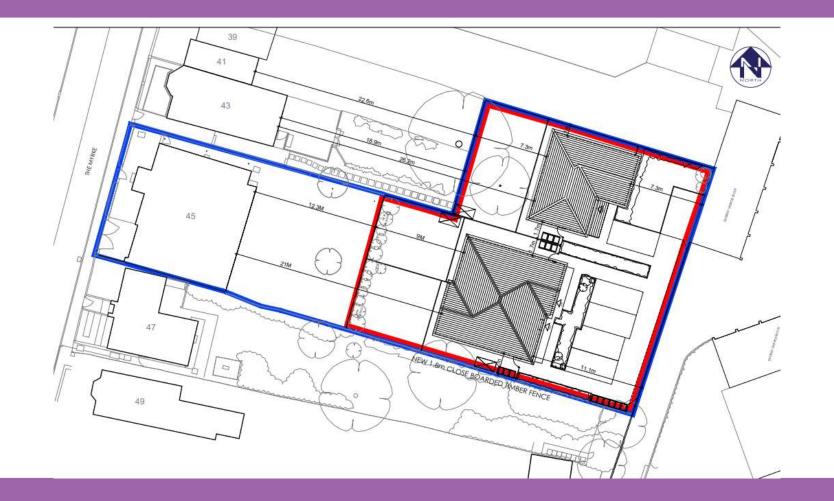


#### 9 – Wider Area





#### 10 – Block Plan



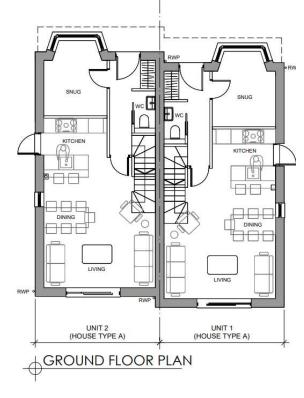


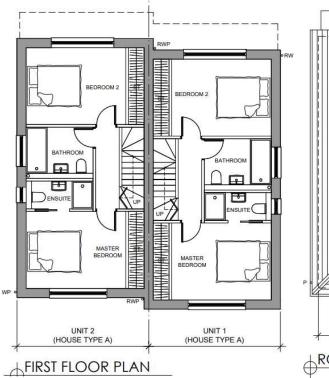
#### 11 – Proposed layout

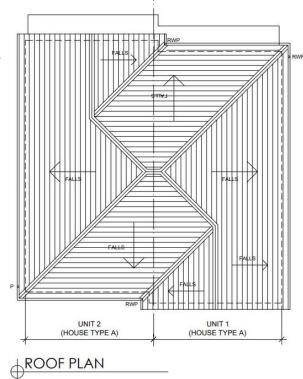




# 12 – Proposed plans - Units 1 and 2









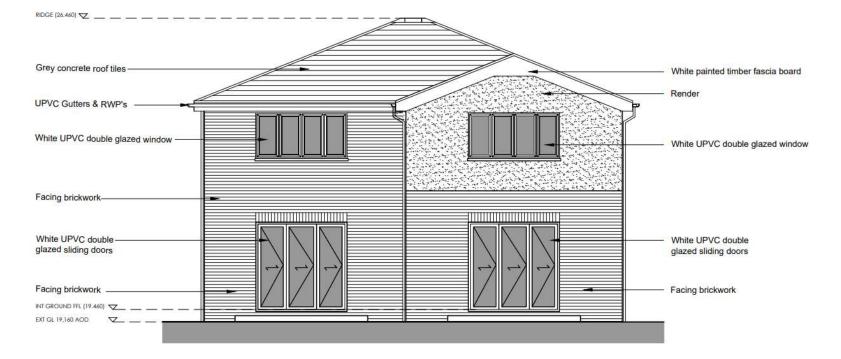
#### 13- Proposed front elevation (Units 1 and 2)







#### 14- Proposed rear elevation (Units 1 and 2)

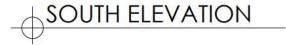


#### WEST ELEVATION



#### 15- Proposed side elevation (Units 1 and 2)







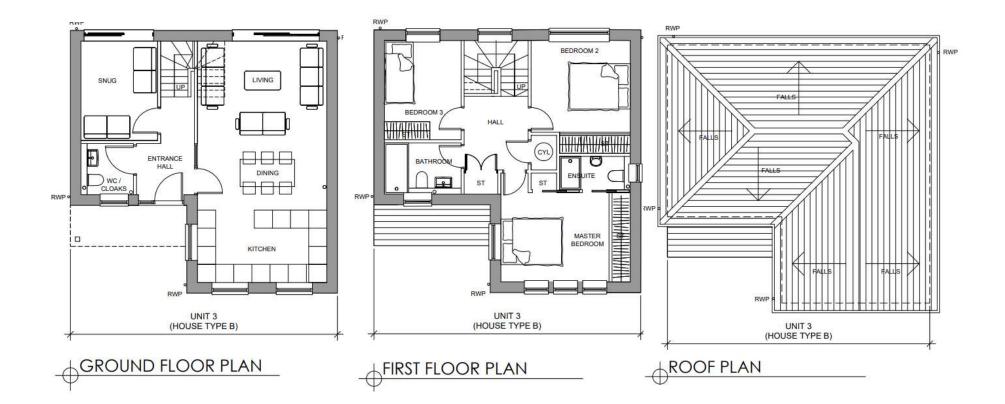
#### 16- Proposed side elevation (Units 1 and 2)

RIDGE (26.460) V		
Grey concrete roof tiles	P.	
UPVC Gutters & RWP's		
White painted timber fascia board		
White UPVC double glazed windows		
Facing brickwork	E.	
White UPVC double glazed door		
INT GROUND FFL (19.460) 🔽		
EXT GL 19.160 AOD		





# 17 – Proposed plans – Unit 3



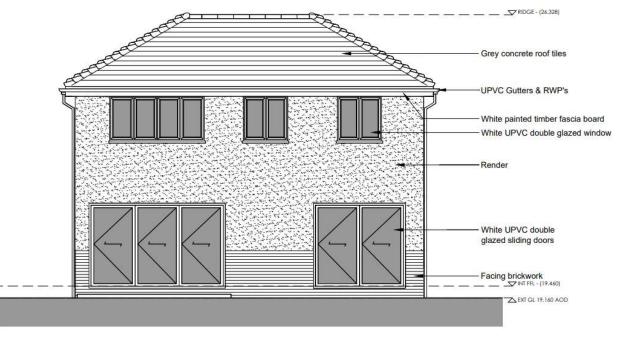


#### 18 – Proposed front elevation (Unit 3)





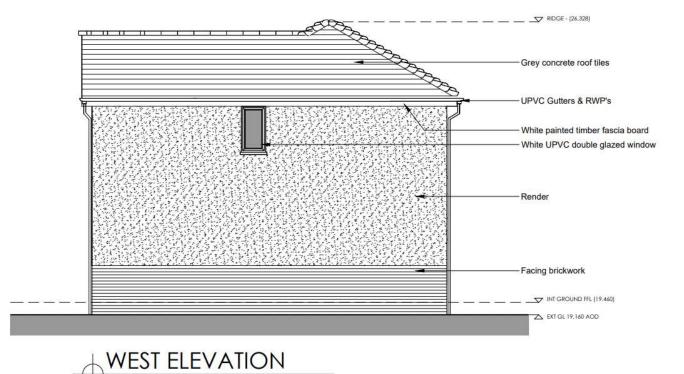
#### 19 – Proposed rear elevation (Unit 3)





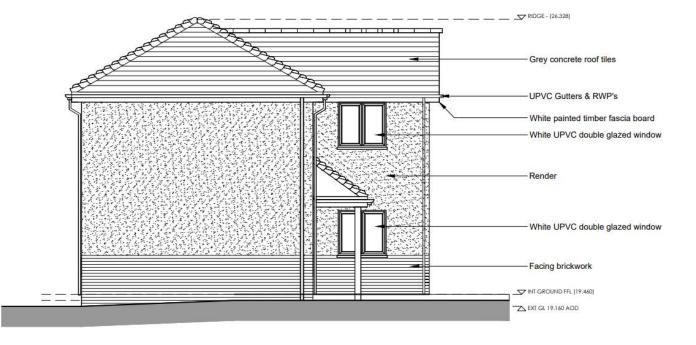


#### 20 – Proposed side elevation (Unit 3)





#### 21 – Proposed side elevation (Unit 3)







# 22 – Proposed streetscene



